BEFORE THE BOARD OF COUNTY COMMISSIONERS OF LANCASTER COUNTY, NEBRASKA

DIRECTING THE COUNTY ENGINEER)TO CONDUCT A STUDY AND THE)PLANNING DEPARTMENT TO WRITE A)REPORT REGARDING VACATING PORTIONS)OF WEST MCKELVIE ROAD, MORE)PARTICULARLY DESCRIBED IN EXHIBIT)"A", AND LOCATED IN LANCASTER)COUNTY, NEBRASKA)

RESOLUTION NO. R-18-0068

WHEREAS, the Board of County Commissioners of Lancaster County, Nebraska, (hereinafter referred to as the "County Board") received a petition, see Exhibit "A" attached hereto and incorporated by this reference, that the public interest will be served by vacating portions of West McKelvie Road, more particularly described in Exhibit "A," located in Lancaster County, Nebraska; and

WHEREAS, pursuant to Neb. Rev. Stat. §§ 39-1723 and 39-1722, within two weeks of the filing of a duly submitted petition with the Lancaster County Clerk, the Board shall by resolution direct the Lancaster County Engineer to study the use being made of such public road and to submit in writing to the County Board within thirty days a report upon the study made and her recommendation as to the vacation or abandonment thereof;

WHEREAS, pursuant to County Resolution No. 3049, the County Board shall also refer this matter to the Lincoln/Lancaster County Planning Department ("Planning") to report in writing to the County Board within thirty days, unless a longer period is granted by the County Board, as to the character and degree of conformity or nonconformity of the proposed vacation to the Comprehensive Plan. Planning must also determine if the road to be vacated is within three miles of the City of Lincoln. If within three miles of the City of Lincoln, City Council approval must also be obtained, and Planning will initiate this process. The City Clerk will forward such approval or disapproval to the County Clerk and the County Board;

NOW, THEREFORE, BE IT RESOLVED, by the Board of County Commissioners of Lancaster County, Nebraska, that the Lancaster County Engineer, or such person designated by the Engineer, shall conduct a study of the use being made of the above-described portion of county road, and to submit in writing to the County Board within thirty days, a report upon the study made and their recommendation as to the vacation thereof; and


BE IT FURTHER RESOLVED, by the Board of County Commissioners of Lancaster County, Nebraska, that Planning shall write a report as to the character and degree of conformity or nonconformity of the proposed vacation to the Comprehensive Plan, and to submit in writing to the County Board within thirty days, unless a longer period is granted by the County Board, a report and its recommendation as to the vacation thereof. Planning shall also determine if the road to be vacated is within three miles of the City of Lincoln. If within three miles, Planning will initiate this process to get the City Council's approval.

DATED this _____ day of _____, 2018.

BY THE BOARD OF COUNTY COMMISSIONERS OF LANCASTER COUNTY, NEBRASKA

APPROVED AS TO FORM this _____ day of _____, 2018.

for PAT CONDON County Attorney PETITION TO VACATE PUBLIC ROAD WITH RELEASE AND WAIVER OF RIGHTS AND TITLE AND QUIT CLAIM TO COUNTY OF LANCASTER, NEBRASKA



RECEIVED

SEP 1 8 2018

LANCASTER COUNTY

CLERK

TO THE COUNTY BOARD OF THE COUNTY OF LANCASTER, NEBRASKA

The undersigned property owner(s) hereby ask and petition you to vacate the following described street/alley/public road, to-wit:

*

County Road numer 1060 Ewest Mikelvie Road] between east line of

<u>East street and east line of S21, T11, R5, 6th frincifal Meridian, 20179</u>SE in the County of Lancaster, Nebraska, to reserve and retain in said street, alley, or other public way such title, rights, easements and privileges as it may deem necessary. In consideration of the vacation of the above described street, alley or other public road, we, and each of us, for ourselves, our heirs, administrators, successors, and assigns, hereby waive and release any and all claims, causes of action, title, rights and demands of every nature, known or unknown, which may accrue to us, or which we now have, or which we may hereafter have as a result of or resulting from such vacation of said street, alley, or other public way; and hereby remise and forever quit claim unto the County of Lancaster, Nebraska and to its successors and assigns forever, all right, title, interest, estate, claim and demand, both at law and in equity, of, in and to all of said street, alley or other public way, together with all and singular there hereditaments thereunto belonging.

TO HAVE AND TO HOLD the above described street, alley or other public way unto the County Lancaster, Nebraska and to its successors and assigns, so that none of the undersigned, nor any person in his, her, their or its name(s) or behalf, shall or will hereafter claim or demand any right or title to the said premises or any part thereof, but they and every one of them shall by these presents be excluded and forever barred. The undersigned hereby represent(s) that he, she, they or it is (are) the owner(s) of the following described property in Lancaster County, Nebraska, abutting on said street, alley or other public way, to-wit:

521, TII, R.S. OM Principal Meridian, Lot 65 SE

Dated this 5_ day of September , 20<u>18</u>

State of <u>Nebrasha</u> <u>Lancaster</u> county))ss

Before me, a notary public qualified for said county, personally came _____

Randall L Tontinson

known to be the identical person(s) who signed the foregoing instrument, and acknowledged the execution thereof to be his, her or their voluntary act and deed for the purposes therein set forth, and acknowledged that he, she or they signed the foregoing instrument with the view of having said County of Lancaster vacate said street, alley or other public road and the County of Lancaster reserving and retaining in said street, alley or other public road such title, rights and privileges as it may deem necessary, together with a waiver and release of any and all claims, causes of action, title, rights, demands and quitclaim.

WITNESS my hand and notarial seal on September 5	<u>5</u> , 20 <u>18</u> .
Maduelink	, Notary Public
My commission expires: <u>April 5.2019</u>	

GENERAL NOTARY-State of itebraska NADINE LINK My Comm. Exp. April 05, 2019

The undersigned hereby represent(s) that he, she, they or it is (are) the owner(s) of the following described property in Lancaster County, Nebraska, abutting on said street, alley or other public way, to-wit:

528, TIL, R.S., 6th Principal Meridian, Lots 20+21NE

Dated this 5 day of September, 2018. Rondall Tuki

State of <u>Nebraska</u> <u>Lancaster</u> County))ss

Before me, a notary public qualified for said county, personally came

Randall L. TONKINSON known to be the identical person(s) who signed the foregoing instrument, and acknowledged the execution thereof to be his, her or their voluntary act and deed for the purposes therein set forth, and acknowledged that he, she or they signed the foregoing instrument with the view of having said County of Lancaster vacate said street, alley or other public road and the County of Lancaster reserving and retaining in said street, alley or other public road such title, rights and privileges as it may deem necessary, together with a waiver and release of any and all claims, causes of action, title, rights, demands and quitclaim.

WITNESS my hand and notarial seal on September 5	, 20 <u>_18</u>
Naderelink	_, Notary Public
My commission expires: <u>April</u> 5, 2019	



The undersigned hereby represent(s) that he, she, they or it is (are) the owner(s) of the following described property in Lancaster County, Nebraska, abutting on said street, alley or other public way, to-wit:

TII, R5, 6th Principal Meridian

Dated this 5 day of September 2018.

State of Nebraska)ss an caster __ County

Alter

My Comm. Exp. April 05, 2019

Before me, a notary public qualified for said county, personally came ______

David Roke Chaiman

known to be the identical person(s) who signed the foregoing instrument, and acknowledged the execution thereof to be his, her or their voluntary act and deed for the purposes therein set forth, and acknowledged that he, she or they signed the foregoing instrument with the view of having said County of Lancaster vacate said street, alley or other public road and the County of Lancaster reserving and retaining in said street, alley or other public road such title, rights and privileges as it may deem necessary, together with a waiver and release of any and all claims, causes of action, title, rights, demands and quitclaim.

WITNESS my hand and notarial seal on	September 5, 2018.
<u>_</u>	a duie link, Notary Public
My commission expires:	2pril 5 2019
GENERAL NOTARY-State of Nebraska	

The undersigned hereby represent(s) that he, she, they or it is (are) the owner(s) of the following described property in Lancaster County, Nebraska, abutting on said street, alley or other public way, to-wit:

S28, TII, R5, Acres 6th Principal Meridian, Lot 35 NE

Dated this <u>S</u> day of <u>September</u> , 20 18.


State of <u>Abraska</u>) Lancaster County)

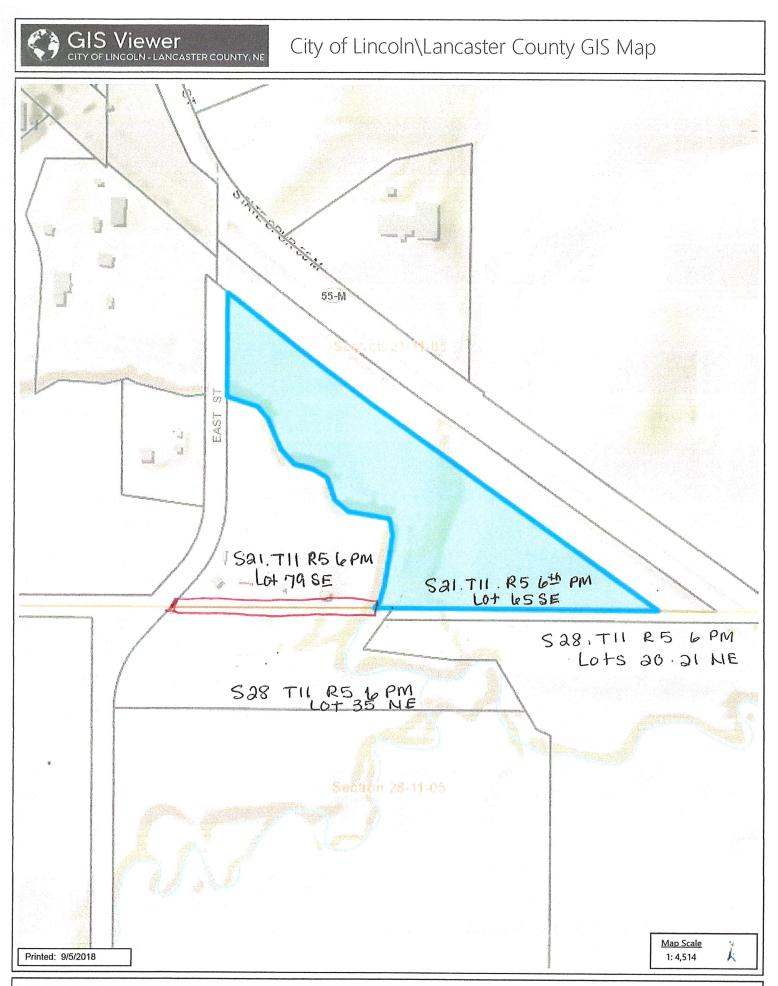
Before me, a notary public qualified for said county, personally came ______

David Roke, Chairman

known to be the identical person(s) who signed the foregoing instrument, and acknowledged the execution thereof to be his, her or their voluntary act and deed for the purposes therein set forth, and acknowledged that he, she or they signed the foregoing instrument with the view of having said County of Lancaster vacate said street, alley or other public road and the County of Lancaster reserving and retaining in said street, alley or other public road such title, rights and privileges as it may deem necessary, together with a waiver and release of any and all claims, causes of action, title, rights, demands and quitclaim.

WITNESS my hand and notarial seal o	n <u>September 5, 2018</u> .
	adue Link_, Notary Public
My commission expires:	april 5.2019





DISCLAIMER: The information is presented on a best-efforts basis, and should not be relied upon for making financial, survey, legal or other commitments. If you have questions or comments regarding the data displayed on this map, please email assessor@lancaster.ne.gov and you will be directed to the appropriate department.

INFORMATION SHEET

This information sheet should be completed by each primary petitioner. The attached"Petition to Vacate with Release and Waiver of Rights and Title and Quit Claim to County of Lancaster, Nebraska" should also be completed according to the instruction contained in the Instruction Sheet.

1.	Petitioner's Name Village of Malcolm
2.	Petitioner's Address 137 E 2nd, P.O. Box 228 Maleolm, Ne 68402
3.	Petitioner's Telephone Number 402 796-2250 - Nadine
	Street/Alley/Public Way sought to be vacated County Road 1060
Cu	est Mikelvie Road] between east Line of East street and east
	ne of SZI, TII, RS, 6th Principal Meridian, Lot 795E
5.	Why are you seeking to have this street/alley/public way vacated?
	Develop land

6. What use(s) do you propose to make of the public way if vacated?

public use ballfield

I (WE) DO INTEND TO PURCHASE (describe area intended to be purchased)

OF THE VACATED PUBLIC WAY WHICH ABUTS THE PROPERTY OWNED BY ME (US) AS DESCRIBED IN THE PETITION TO VACATE PUBLIC ROAD.



Prior to the public hearing the property will be appraised. The purchase price of the portion you intend to buy must be deposited with the County Clerk before receiving a deed to said property or the property will be sold to any other party willing to pay the purchase price. The vacation resolution will not become final until the full price of the entire public road proposed to be vacated has been paid.

BE SURE THAT THE PETITION TO VACATE PUBLIC WAY HAS BEEN COMPLETED AND IS ATTACHED TO THE INFORMATION SHEET.

PETITION FOR VACATION OF PUBLIC ROAD

The undersigned registered voters of Lancaster County, Nebraska reside within ten (10) miles of a segment of public road right-of-way described as:

a map of which is attached hereto, hereby petition the County Board of Lancaster County to vacate said segment of public road for the reason that:

And further request that a time and date be set for a public hearing before the County Board on this matter.

1. pinan 2 Minzel 3. 4. 5. 6. Ź. 8. 9 10. evi 11 0x hitze 12. chek 13.4 14. 2m 15. ach r

NAME

ADDRESS

331 Education Dr NE 685ZY N IN 057 pol incoln 68818 and 402 colm.N E 68402 800 reet Lincoln Ne 6852A 11680 Dec 13240 V 68402 colm 84102 2 Marries Malcoin, 495 S. 12210 W, FLETCHER AVE 126 3 Malco milt