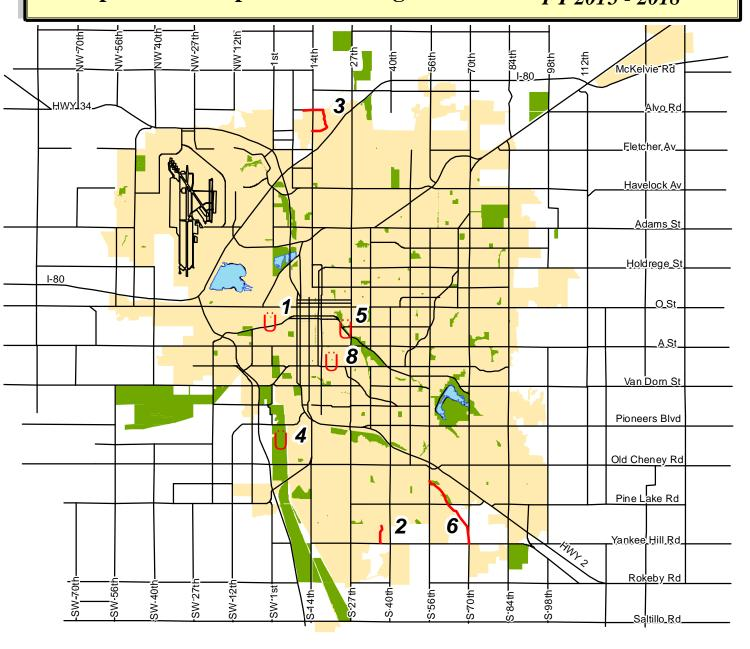

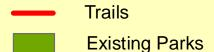


Lincoln Metropolitan Planning Organization Transportation Improvement Program

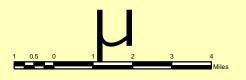
Ped, Bike and Trails FY 2015 - 2018







- #1 Rosa Parks Way Trail
- #2 Cavett Elem. to Grainger Connector
- #3 StoneBridge Trail
- #4 Wilderness Park Bridge
- #5 Billy Wolff Trail
- #6 Beal Slough Trail Project
- #7 Hickman Road Trail Connections
- #8 SRTS Pedal to Prescott Infrastructure



Lower Platte South Natural Resources District





Consult the detailed project descriptions and funding summary for further information.

2015-202	18 LINCOLN CITY/LANCASTER COUNTY, NEBRASKA		AGENCY: Ped	, Bike & Trails					
TRANSPO	ORTATION IMPROVEMENT PROGRAM		DIVISION: Plan	nning Area Projects					
	PROJECT			PROGRAMI	MED EXPENDITURE	S & FUNDING S	OURCES (FS) (000's)	
	(Location & Distance)			PRIORITY PROJECTS					
PROJ NO	(Improvement Description)		PRIOR FISCAL					COST BEYOND	TOTAL PROJECT
(Map)	(Control Number) (Project Number	er) (Work Phase)	YEARS FS	2014-15 FS	2015-16 FS	2016-17 FS	2017-18 FS	PROGRAM	COSTS
	Lower Platte South Natural Resource District								
1	Rosa Parks Way Trail								
	Railroad Undercrossing trail west of 1st and J Street,900 feet long and 10 feet wide concrete surfa	ice							
	C.N. 12945 ENH-55(164								
		PE PE		56.0 TA1					
		Construction		14.0 NR 237.6 TA1					
		Construction		59.4 NR					
		Construction		50.0 RT					
		Construction	n	5.0 GP					
		TOTAL	0.0	422.0	0.0	0.0	0.0		422.0
	Salt Creek Levee Trail, N. 14th Street to Cornhusker Highway Develop a 10-foot wide concrete trail on the Oak Creek and Salt Creek Levees. This is a 4,950 for concrete trail that begins were the newly constructed Haymarket Ball Park Trail terminates and wil continue northeasterly to Cornhusker Highway and connect to the northern segment of the Salt Creek Levee trail system.								
		PE		40.0 RTP					
		PE		10.0 NR					
		Construction Construction		284.0 RTP 71.0 NR					
		Const/CE		40.0 RTP					
		Const/CE		10.0 NR					
		TOTAL		455.0	0.0	0.0	0.0	0.0	455.0
	City of Lincoln Parks & Recreation Department								
	Cavett Elem. to Grainger Connector Concrete Trail, 10 foot wide, Tierra-Williamsburg connection at 37th & San Mateo to connect Cave San Mateo south to Yankee Hill Road, 0.5 Miles C.N. 13079 ENH-55(172	•							
		Construction		295.7 TA2					
		Construction		73.9 LN					200
		TOTAL	0.0	369.6	0.0	0.0	0.0	0.0	369.6

7/27/2015 G-1

2015-202	18 LINCOLN CITY/LANCASTER COUNTY, NEBRASKA			AGENCY: Ped,	Bike & Trails					
TRANSPO	ORTATION IMPROVEMENT PROGRAM			DIVISION: Plan	ning Area Projects					
	PROJECT					MED EXPENDITURE		OURCES (FS) (000's)	
	(Location & Distance)		Pi	RIORITY PROJECTS	S		COST	TOTAL		
PROJ NO	(Improvement Description)			PRIOR FISCAL					BEYOND	PROJECT
(Map) 4	(Control Number) (F Stonebridge Trail	Project Number)	(Work Phase)	YEARS FS	2014-15 FS	2015-16 FS	2016-17 FS	2017-18 FS	PROGRAM	COSTS
	Design and construction of a 10' wide, concrete bicycle/pedestrian trail connecting th Alvo Road Trail. This trail will begin at North 14th Street and Humphrey Avenue and neighborhood and ends at the north entrance of Kooser Elementary at Alvo Road. To	proceed through t								
	C.N. 13213	ENH-55(177)								
			PE PE ROW ROW Construction Construction TOTAL	4.4 LN 12.0 TA2 3.0 LN	67.6 TA2 367.7 TA2 108.8 LN 544.1	0.0	0.0	0.0		581.3
5	Wilderness Park Bridge									
5	This project is to remove and replace an existing 10 feet wide and 150 feet long arche Blvd. and Old Cheney in Wilderness Park. The new bridge will also be 10 feet wide a		between Pioneer							
			Construction		246.0 RTP					
			Construction TOTAL	0.0	94.6 LN 340.6	0.0	0.0	0.0		340.6
6	Billy Wolff Trail Removal and replacement of the ramp on Billy Wolff Trail west of 27th and trail going bridge located south of Randolph. Total length of the project is 1,050 feet. This proje and replace it with a 10 feet wide, 5" thick concrete.									
	R	TP 2014 (002)								
		, ,	PE/Design		16.7 RT					
			PE/Design Construction		4.2 LN 175.5 RT					
			Construction		23.9 LN					
		Constr	Construction ruction Engineering ruction Engineering ruction Engineering		20.0 GP 8.4 RT 2.1 LN	2.1 LN				
		0011011	TOTAL	0.0	250.8	2.1	0.0	0.0		252.9
7	Beal Slough Trail Project									
,	Trail project to extend southeasterly along the Beal Slough Channel from 56th Street &Yankee Hill Road. The trail will be on city owned property to Pine Lake Road where Pine Lake Road (included with the street project). The trail will continue southeast pa Slough Channel, connecting to 70th Street. Ten foot concrete trail on 20 foot right of	it will connect wit rallel to the railro	th an underpass at ad and the Beal							
			Construction				884.5 TA2			
			Construction TOTAL	0.0	0.0	0.0	221.1 LN 1,105.6	0.0	0.0	1,105.6
				0.0	0.0	0.0	.,.30.0		3.0	,

7/27/2015 G-2

2015-201	18 LINCOLN CITY/LANCASTER COUNTY, NEBRASKA			AGENCY: Ped	, Bike & Trails					
TRANSPO	DRTATION IMPROVEMENT PROGRAM			DIVISION: Plan	nning Area Projects					
	PROJECT							OURCES (FS) (000's)	
	(Location & Distance)		P	RIORITY PROJECT	S		COST	TOTAL		
PROJ NO	(Improvement Description)			PRIOR FISCAL					BEYOND	PROJECT
(Map)	(Control Number) (Pr	oject Number)	(Work Phase)	YEARS FS	2014-15 FS	2015-16 FS	2016-17 FS	2017-18 FS	PROGRAM	COSTS
	City of Hickman									
8	Hickman Road Trail Connections									
	West connection: Eight-foot wide concrete bicycle/pedestrian trail to link existing north and include pedestrian crossing signals and drainage improvements. East connection: foot wide concrete bicycle/pedestrian trail from 6th & Locust to Hickman Road & Larksp crossings and a new 10 foot wide trail bridge.	Approximately	3,600 linear foot, 8							
	C.N. 13134 E	NH-55(174)								
			PE PE	100.1 TE						
			ROW	25.0 HIC	58.4 TA1					
			ROW		14.6 HIC					
			Construction			239.9 TA1				
			Construction Construction			367.7 TA1				
			TOTAL	125.1	73.0	151.9 HIC 759.5	0.0	0.0		957.6
	Note: PE = PE/NEPA/Design/RC; Construction includes Construction Engineering		TOTAL	120.1	73.0	155.5	0.0	0.0		957.0
	Safe Routes to School									
9	SRTS Pedal to Prescott Infrastructure									
	Replace existing pedestrian-bike facility and entry into the Prescott School grounds wit pedestrian and bike connection. Location: along S 20th Street Distance: 1250 feet	h a new perma	nent concrete							
	C.N. 13187 SF	RTS-55(176)								
			PE/NEPA/Design Construction	38.5 SR		74.0.00				
			Construction			71.0 SR 18.9 SR				
			TOTAL	38.5	0.0	89.9	0.0	0.0		128.4
10	Pioneers Park Trail Phase III									
	Extend the existing trail in Pioneers Park to the western edge of the park. This will inclu 6575 feet of additional trail, 550 feet will be 8 feet wide concrete, 6025 feet of 8 feet wide imestone and 85 feet in length of bridge.									
			PE		36.0 RTP					
			PE		9.0 LN					
			Construction		9.0 LIN	329.9 RTP				
			Construction			82.5 LN				
			Const/CE			36.0 RTP				
			Const/CE			9.0 LN				
			TOTAL	0.0	45.0	457.4	0.0	0.0	0.0	502.4

G-3

7/27/2015

	18 LINCOLN CITY/LANCASTI ORTATION IMPROVEMENT				AGENCY: Ped, DIVISION: Plan	Bike & Trails ning Area Projects					
	ı	PROJECT				PROGRAMI	MED EXPENDITURE	S & FUNDING SO	OURCES (FS) (000's)	
	(Loca				PI	RIORITY PROJECT	s				
PROJ NO (Map)		rovement Description) (Control Number)	(Project Number)	(Work Phase)	PRIOR FISCAL YEARS FS	2014-15 FS	2015-16 FS	2016-17 FS	2017-18 FS	COST BEYOND PROGRAM	TOTAL PROJECT COSTS
	WY (Wyuka Funds)				0.0	0.0	0.0	0.0	0.0		
	NR (Lower Platte South Natural Re	esource District Funds)			0.0	164.4	0.0	0.0	0.0		
	GP (Great Plains Trail Network Pri	ivate Contributions)			0.0	25.0	0.0	0.0	0.0		
	RT (Railroad Transportation Safety	y District)			0.0	250.6	0.0	0.0	0.0		
	LN (City of Lincoln Funds)				7.4	316.5	93.6	221.1	0.0		
	HIC (City of Hickman Funds)				25.0	14.6	151.9	0.0	0.0		
	PR (Other Private Contributions)				0.0	0.0	0.0	0.0	0.0		
	OF (Other Funds)				0.0	0.0	0.0	0.0	0.0		
			SUB-TOTAL I	LOCAL FUNDING	32.4	771.1	245.5	221.1	0.0	0.0	1,270.
				TOTAL	. #REF!	#REF!	#REF!	#REF!	#REF!	0.0	#REF!
	STATUS OF PREVIOUS YEA	ARS PROJECTS									
	Lincoln Wyuka Stables Ren	ovation C.N. 13063	ENH-55(170)								
	Haymarket Ball Park Trail	C.N. 12781	STPB-55(151)								
	Lincoln West "O" Historic H	ighway Project C.N. 12946	ENH-5266(2)								
	Lincoln Walks to School										
	Under Contract in FY 201	<u>3-14</u>									
	Jamaica North Trail	C.N. 12879	ENH-55(160)								

7/27/2015 G-4