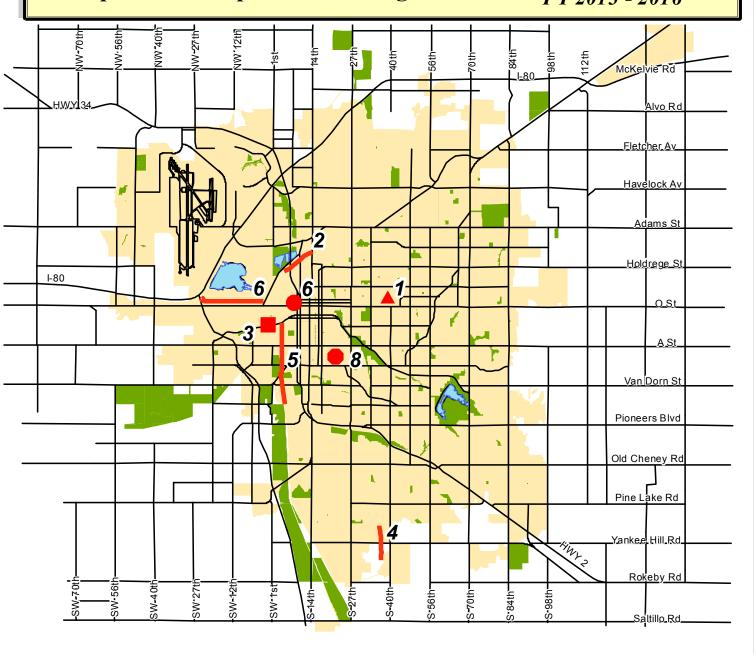



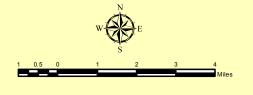
Lincoln Metropolitan Planning Organization Transportation Improvement Program

Ped, Bike and Trails *FY 2013 - 2016*





- West "O" Project
- Pedestrian Bridge
- Wyuka Renovation
- Prescott SRTS
- Trails
- Existing Parks



Lower Platte South Natural Resources District



Consult the detailed project descriptions and funding summary for further information.

2013-201	16 LINCOLN CITY/LANCASTER COUNTY, NEBRASKA		AGENCY: Ped,	Bike & Trails					
TRANSI	PORTATION IMPROVEMENT PROGRAM		DIVISION: Plani	ning Area Projects					
	PROJECT		PROGRAMMED EXPENDITURES & FUNDING SOURCES (FS) PRIORITY PROJECTS						
	(Location & Distance)			PI		COST	TOTAL		
PROJ NO	(Improvement Description)		PRIOR FISCAL					BEYOND	PROJECT
(Map)	(Control Number)		YEARS FS	2012-13 FS	2013-14 FS	2014-15 FS	2015-16 FS	PROGRAM	COSTS
	Nebraska Department of Roads								
1	Lincoln Wyuka Stables Renovation								
	Wyuka Cemetery, Stables Renovation of the cemetery stable building (1909), located in Lincoln's historic W Cemetery Park and Gardens. The 124-acre cemetery was listed in the National Register of Historic Places i primarily for its significance to the history of landscape design in Nebraska. Chartered by the State of Nebra 1869, Wyuka is the oldest example of a "rural" cemetery in the State. It is located in central Lincoln between 42nd streets and from O Street to Vine Street.	in 1981, iska in							
	C.N. 13063 ENH-55(170)								
		EPA/Design	80.0 TE						
		EPA/Design Construction	20.0 Wy	420.0 TE					
		Construction		158.0 Wy					
		TOTAL	100.0	578.0	0.0	0.0	0.0	0.0	678.0
	Lower Platte South Natural Resource District								
2	Haymarket Ball Park Trail Charleston to 14th Street on Salt Creek Levee Trail, 5300 feet long, 10 feet wide with concrete surface C.N. 12781 STPB-55(151)								
		Construction		286.5 TE					
		Construction TOTAL	0.0	402.4 NR 688.9	0.0	0.0	0.0	0.0	688.9
		TOTAL	0.0	000.9	0.0	0.0	0.0	0.0	000.5
3	Rosa Parks Way Trail Railroad Undercrossing trail west of 1st and J Street,900 feet long and 10 feet wide concrete surface C.N. 12945 ENH-55(164)								
	C.N. 12343 ENTI-53(104)	PE	21.2 TE						
		PE	5.2 NRD						
		Construction		240.0 TE					
		Construction Construction		35.0 NR 39.9 RT					
		Construction		5.0 GP					
		TOTAL	26.4	319.9	0.0	0.0	0.0		346.3
	City of Lincoln Parks & Recreation Department								
	City of Efficient Facks & Recreation Department								
4	Cavett Elem. to Grainger Connector Concrete Trail, 10 foot wide, Tierra-Williamsburg connection at 37th & San Mateo to connect Cavett Elemen & San Mateo south to Yankee Hill Road, 0.5 Miles	ntary, 36th							
	C.N. 13079 ENH-55(172)	Construction		360.0 TE					
		Construction		90.0 LN					
		TOTAL	0.0	450.0	0.0	0.0	0.0	0.0	450.0

2013-2016 LINCOLN CITY/LANCASTER COUNTY, NEBRASKA		AGENCY: Ped, Bike & Trails										
TRANSI	PORTATION IMPROVEMENT PROGRAM	DIVISION: Planning Area Projects										
	PROJECT	PROGRAMMED EXPENDITURES & FUNDING SOURCES (FS)										
	(Location & Distance)		PI	RIORITY PROJECT	S		0007	TOTAL				
PROJ NO	(Improvement Description)	PRIOR FISCAL					COST BEYOND	PROJECT				
(Map)	(Control Number)	YEARS FS	2012-13 FS	2013-14 FS	2014-15 FS	2015-16 FS	PROGRAM	COSTS				
5	Jamaica North Trail Calvert Street to 'J' Street, 2.5 miles, Jamaica North Trail on abandoned railroad right-of-way. A concrete trail connection with the limestone aggregate surface along Wilderness Park, the West "A" Neighborhood and 4th & J Streets. This connects with on-street routes leading to the Haymarket. Upon completion, the Jamaica North Trail will be 10 miles long and provide a connection to the Homestead Trail. 2.25 miles C.N. 12879 ENH-55(160) PE/NEPA/Design PE/NEPA/Design Construction Construction TOTAL City of Lincoln Projects: Urban Development Lincoln West "O" Historic Highway Project		452.8 TE 113.2 LN 566.0	0.0	0.0	0.0		642.4				
	Historic Detroit-Lincoln-Denver (DLD) plaza & visitors center at 2nd & West 'P' Street and trail from the Salt Creek Bridge to Homestead Expressway (US-77). Historical transportation project to includes an interpretive area for the historic DLD Highway, streetscape improvements to West 'O' Street and construction of a Salt Creek Levee Connector Trail. The trail extends along West "O" from the Salt Creek Bridge to Homestead Expressway (US-77). C.N. 12946 ENH-5266(2) PE/NEPA/Design PE/NEPA/Design Construction Construction Construction Engineering Construction Engineering TOTAL		467.6 TE 113.8 LN 35.1 TE 8.8 LN 625.3	0.0	0.0	0.0		761.6				
	City of Hickman											
7	Hickman Road Trail Connections West connection: Eight-foot wide concrete bicycle/pedestrian trail to link existing north and south sides of Hichman Road and include pedestrian crossing signals and drainage improvements. East connection: Approximately 3,600 linear foot, 8 foot wide concrete bicycle/pedestrian trail from 6th & Laocust to Hichman Road & Larkspur Drive, including two traffic crossings and a new 10 foot wide trail bridge. C.N. 13134 ENH-55(174) PE PE NDOR PE NDOR PE NDOR PE Construction Construction TOTAL Note: PE = PE/NEPA/Design/RC Construction includes Construction Engineering	24.0 Hick 8.0 TE	473.0 TE 118.0 Hick 591.0	0.0	0.0	0.0		717.0				

2013-201	16 LINCOLN CITY/LANCASTER COUNTY, NEBRASKA	AGENCY:	Ped,	Bike & Trails										
TRANSPORTATION IMPROVEMENT PROGRAM		DIVISION:	Plan	ning Area Projects										
PROJECT				PROGRAMMED EXPENDITURES & FUNDING SOURCES (FS)										
	(Location & Distance)			P	RIORITY PRO	JECT	S							
PROJ NO	(Improvement Description)	PRIOR FISCAL									COST BEYOND	TOTAL PROJECT		
(Map)	(Control Number)	YEARS	FS	2012-13 FS	2013-14	FS	2014-15	FS	2015-16	FS		COSTS		
	Safe Routes to School													
_														
	SRTS Pedal to Prescott Infrastructure													
	Replace existing pedestrian-bike facility and entry into the Prescott School grounds with a new permanent concrete													
	pedestrian and bike connection. Loocation: along S 20th Street Distance: 1250 feet													
	C.N. 13187 SRTS-55(176)													
	PE/NEPA/Design			38.5 SRTS										
	Construction			71.0 SRTS										
	CE			18.9 SRTS										
	TOTAL	0.0)	128.3	0.0)	0.0	0	0	.0		128.3		
9	Lincoln Walks to School													
	This is a Teach a Kid to Fish non-infrastructure educational and information and assessment program funded through Safe Routes Nebraska. This is aimed at promoting safety and the benefits of walking and riding to school and promoting healthy lifestyles for Lincoln students.													
	RC			5.0 SRTS										
	NDOR			2.0 SRTS										
	Program Costs			67.8 SRTS										
	Close-out			1.0 SRTS										
	TOTAL	0.0)	75.8	0.0)	0.0	0	0	.0		75.8		
											1			

2013-2016 LINCOLN CITY/LANCASTER COUNTY, NEBRASKA		AGENCY: Ped	Bike & Trails								
TRANSI	PORTATION IMPROVEMENT PROGRAM	DIVISION: Planning Area Projects									
	PROJECT	PROGRAMMED EXPENDITURES & FUNDING SOURCES (FS)									
	(Location & Distance)			TOTAL							
PROJ NO	(Improvement Description)	PRIOR FISCAL					COST BEYOND	TOTAL PROJECT			
(Map)	(Control Number)	YEARS FS	2012-13 FS	2013-14 FS	2014-15 FS	2015-16 FS	PROGRAM	COSTS			
	PROGRAM SUMMARY										
	FEDERAL FUNDING										
	RTP (Recreational Trails Program)		0.0	0.0	0.0	0.0					
	TE (STPB - Sub-Allocation, Transportation Enhancement)		2,735.1	0.0	0.0	0.0					
	SRTS (Safe Routes to School)	0.0	204.1	0.0	0.0	0.0					
	SUB-TOTAL FEDERAL FUNDING	372.0	2,939.2	0.0	0.0	0.0	0.0	3,311.2			
	STATE FUNDING										
	NE (State Revenue / Aids)	0.0	0.0	0.0	0.0	0.0					
	SUB-TOTAL STATE FUNDING	0.0	0.0	0.0	0.0	0.0	0.0	0.0			
	LOCAL FUNDING										
	Wyuka (Wyuke Funds)	20.0	450.0	2.2	0.0						
	NRD (Lower Platte South Natural Resource District Funds)	20.0	158.0	0.0	0.0	0.0					
	· · · · · · · · · · · · · · · · · · ·	5.2	437.4	0.0	0.0	0.0					
	GPTN (Great Plains Trail Network Private Private Contributions)	0.0	5.0	0.0	0.0	0.0					
	RTSD (Railroad Transportation Safety District)	0.0	39.9	0.0	0.0	0.0					
	LN (City of Lincoln Funds)	43.9	325.8	0.0	0.0	0.0					
	Hickman (City of Hickman Funds)	24.0	0.0	0.0	0.0	0.0					
	PR (Other Private Contributions)	0.0	0.0	0.0	0.0	0.0					
	OF (Other Funds)	0.0	0.0	0.0	0.0	0.0					
	SUB-TOTAL LOCAL FUNDING	93.1	966.1	0.0	0.0	0.0	0.0	1,059.2			
	TOTAL	465.1	3,905.3	0.0	0.0	0.0	0.0	4,370.3			

2013-2016 LINCOLN CITY/LANCASTER COUNTY, NEBRASKA			AGENCY: Ped, Bike & Trails										
TRANSPORTATION IMPROVEMENT PROGRAM DIVISION: Planning Area Projects													
	PROJECT	PROGRAMMED EXPENDITURES & FUNDING SOURCES (FS)											
	(Location & Distance)				PI	RIORITY PRO	JECT	S					
PROJ NO	(Improvement Description)	PRIOR FISCAL									COST BEYOND	TOTAL PROJECT	
(Map)	(Control Number)	YEARS	FS	2012-13	FS	2013-14	FS	2014-15	FS	2015-16	FS	PROGRAM	
	Status of Previous Years Projects												
	Completed or Under Contract in FY 2011-12												
	None												